

Engineering Geological Aspects of Embankment Dams on Mercia Mudstone

Tim Blower, CEng, MICE, CGeol, FGS



Outline of Presentation

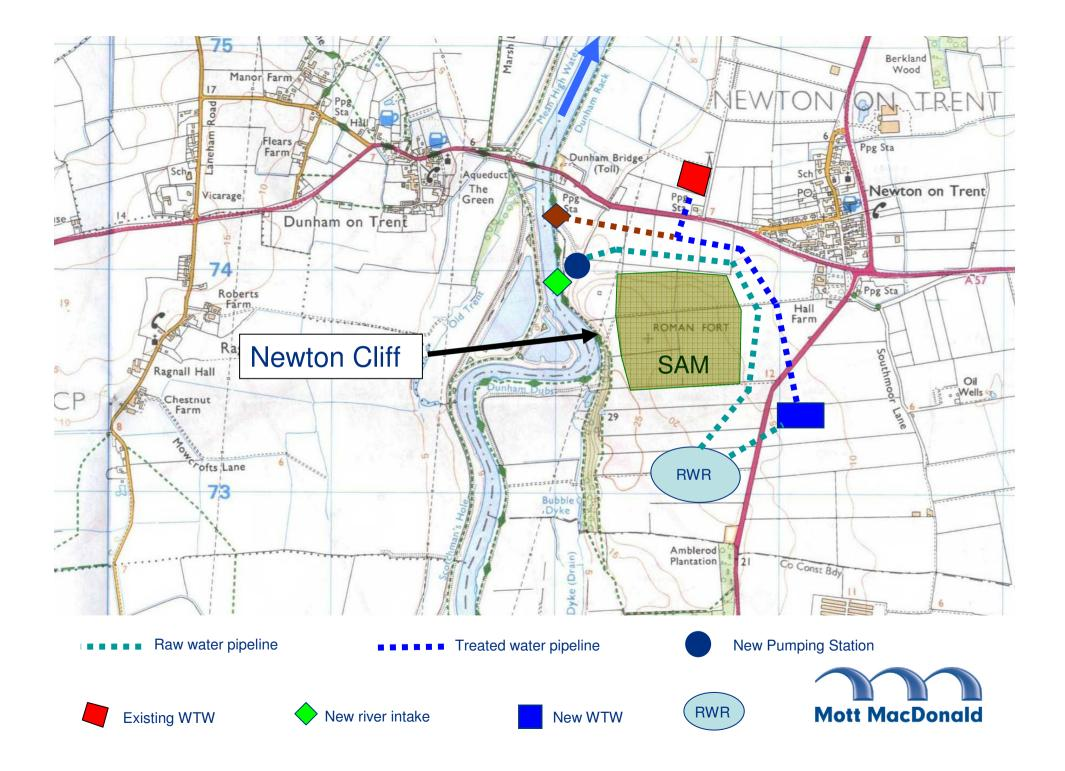
- Introduction
- Lincoln case study
- Initial studies into Mercia Mudstone
- Site investigations
- Research on historical dams
- Observations
- Lincoln case study reprise



Introduction

- Lincoln WTW Project
- Promoters are ANGLIAN WATER
- Forecast supply deficit of 20 MI/d by 2035 in Lincoln area
- Business Case solution is a new 20 MI/d treatment works in the Lincoln area
- To satisfy future demand growth in this area, but also to improve resilience (increasing demand further south)





Lincoln WTW Project – Storage Reservoir

- Earth fill embankment
 dam
- Roughly oval shape
- 10 days storage including outage time
- Capacity 285,000m³
- Earthworks volumes cut & fill: 220,000m³





Desk Study

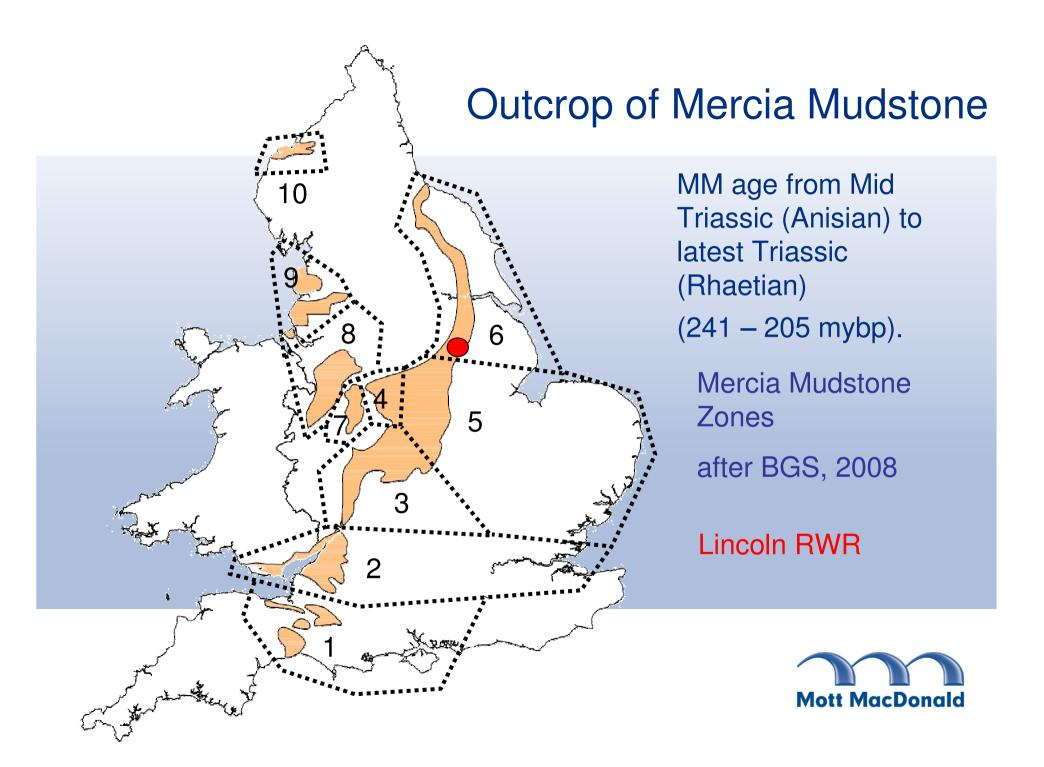
- Project Constraints
- Risk Areas
- Planning the Gl
- Initial studies on the Mercia Mudstone
- Walkover survey



General References on Mercia Mudstone

- Chandler, R.J. & Forster, A (2001). Engineering in Mercia mudstone. CIRIA Report C570.
- Hobbs, P.R.N. et. al. (2001). Engineering Geology of British Rocks and Soils - Mudstones of the Mercia Mudstone Group; BGS Research Report RR/01/02.
- Howard, A.S. et.al. (2008). A Formational Framework for the Mercia Mudstone Group (Triassic) of England and Wales; BGS Research Report RR/08/04.





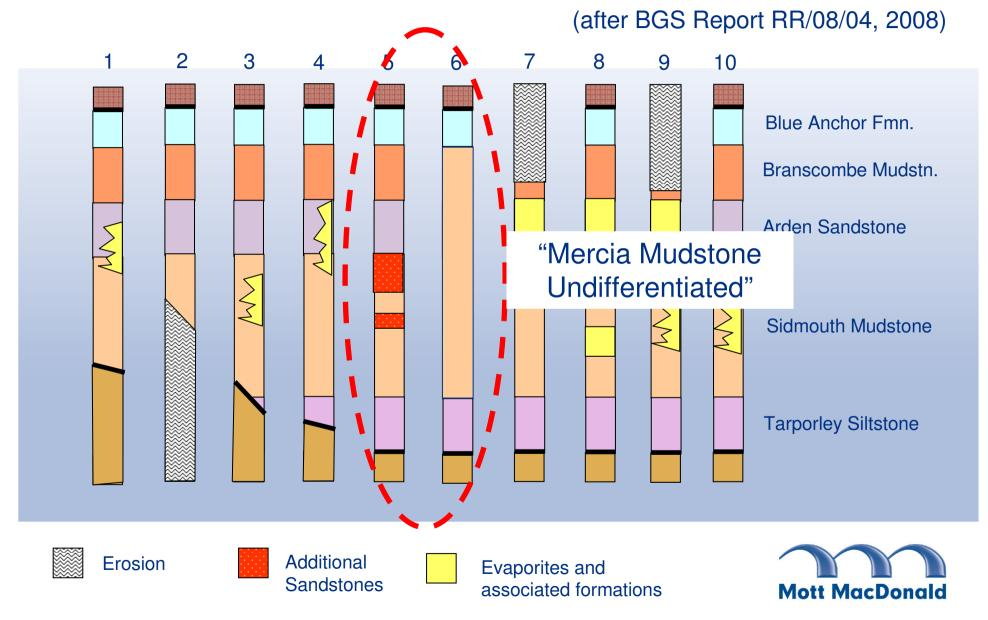
Stratigraphy

(after BGS Report RR/08/04, 2008)

	Penarth Group	Penarth Group				
Ε	Blue Anchor Formation	Green-grey dolomitic siltstone & silty mudstone				
D	Branscombe Mudstone Formation	Red-brown mudstone and siltstone with grey patches; gypsum/anhydrite in nodules and veins.				
С	Arden Sandstone Formation	Grey, green and purple mudstone interbedded with paler siltstone and sandstone				
в	Sidmouth Mudstone Formation	Red-brown mudstone and siltstone with reduction patches; dolomitic siltstone; gypsum/anhydrite in nodules and veins. Thick halite in some areas.				
Α	Tarporley Siltstone Formation	Interbedded micaceous siltstone, mudstone and fine sandstone; gypsum in small nodules				
	Sherwood Sandstone Group					



Stratigraphy



Depositional Environments

- Mercia Mudstone Group: deposited in a mudflat environment
- Four main depositional processes
 - Settling out of mud and silt in brackish or hypersaline estuarine waters;
 - Rapid deposition of sheets of silt / fine sand, transported by flash floods;
 - Accumulation of wind blown dust on wet mudflat surfaces, and
 - Chemical precipitation of salts, principally halite & gypsum, from marine-sourced hypersaline water bodies.



Lithologies

- Mercia Mudstone Group:
- Clays \rightarrow Mudstones
- Siltstones & Sandstones
- "Skerries"
 - Thin bands of dolomitic siltstone and fine sandstone
- Evaporites
 - Gypsum, Anhydrite veins & distributed nodules
 - Halite thicker beds, especially in NW England



Weathering

Simplified weathering scheme for Mercia Mudstone

Weathering Grade		Description	
Fully weathered	IVb	Matrix only	
Partially weathered	I IVa Matrix with occasional claystone pellets 30mm diameter, but more usually coarse s		
		Matrix with frequent lithorelicts up to 25mm. As weathering progresses, lithorelicts become less angular	
	II	Angular blocks of unweathered marl with virtually no matrix	
Unweathered	I	Mudstone (often jointed and fissured)	
Source: CIRIA 570 (20	001)		



Conclusions from Initial Studies

- Mercia Mudstone Group:
- Clays & mudstones of variable strength & stiffness
- Lithologically variable (siltstones, sandstones, skerries)
- Highly variable permeability fissure permeability
- Evaporites
 - Chemically aggressive
 - Dissolution issues



Site Investigations

Site Investigation comprises:

- Desk studies
- Site walkover and field observations
- Ground investigations
 - Exploratory GI
 - Main GI
 - Supplementary GI



Field Observations

Field Observations on Permeability

- Trial pit spoil crumbly, almost granular appearance
- When wetted & moulded, became very plastic "gritty clay"
- Appears to be of low permeability





Field Observations

Field Observations on Strength

- At Newton Cliff steep slopes
- Slope angle estimated
- Strong bands of mudstone, skerries, gypsum, etc.
- overall effect is soil or "rock" mass with significant c' component





- Cable Percussive boreholes
- Rotary drilled boreholes
- Trial pits
- Field and laboratory testing

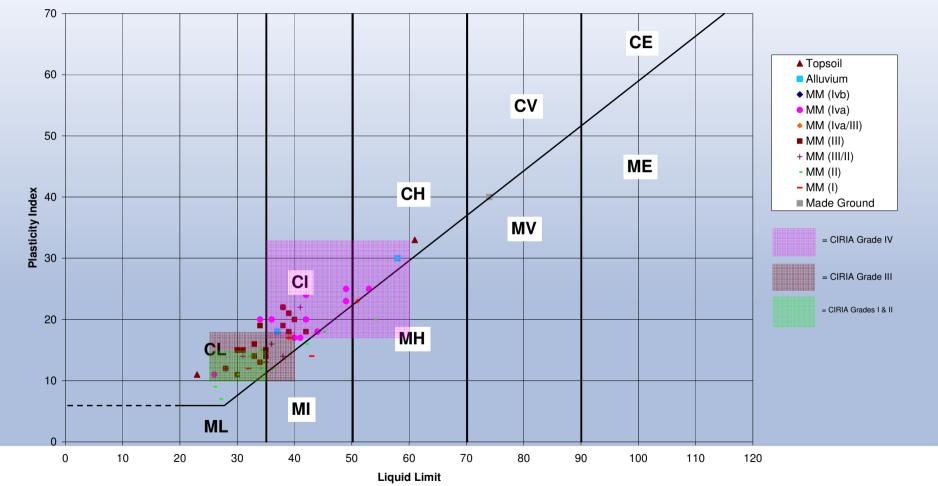
- CPT testing
- In-situ permeability tests
- Piezometer installation
- Groundwater monitoring



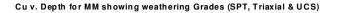


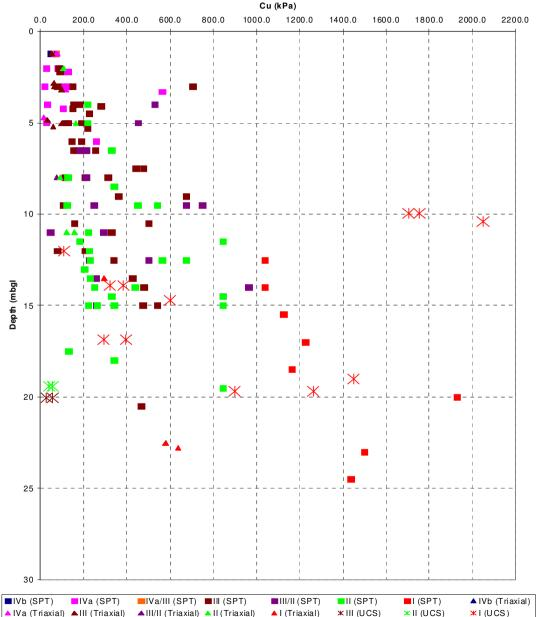


Lincoln WTW Plasticity Chart (All Data)









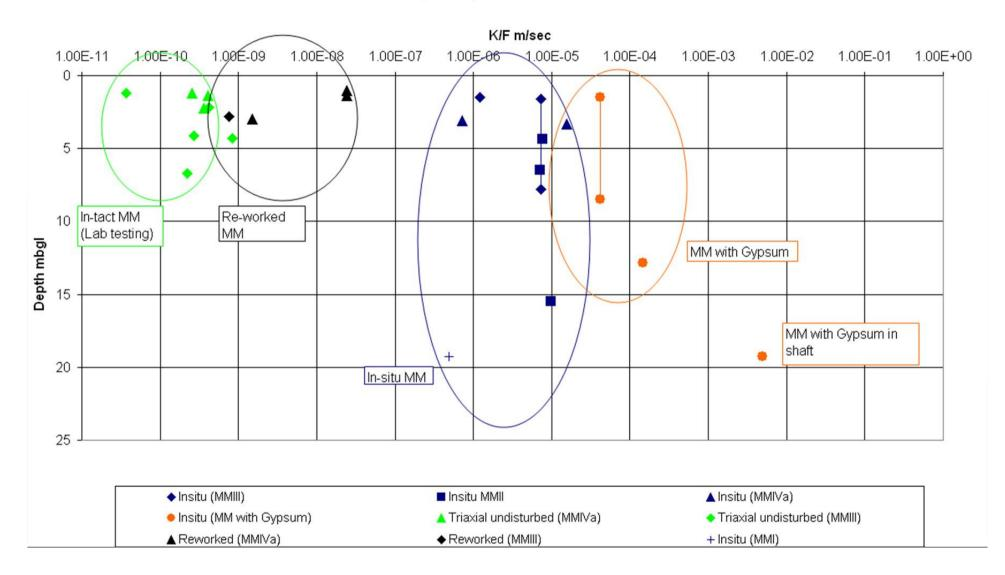
Strength & Stiffness

Interpreted from:

- SPT tests
- Triaxial Tests
- UCS tests

Correlates with depth and weathering grade





Permeability v. Depth in the Mercia Mudstone



Gypsum veins common

High sulphates -

Equivalent to Class DS3 in soils and DS4 in groundwater





Conclusions from Site Investigations

Ideal properties for an earth-filled embankment dam

- Consistent and predictable strength
- Consistently low permeability
- Workable in bulk earthworks
- Resistant to deterioration in poor weather
- Chemically inert and non aggressive

In the light of these uncertainties, it was considered appropriate to examine previous case histories of dams on Mercia Mudstone

Embankment Dams on Mercia Mudstone

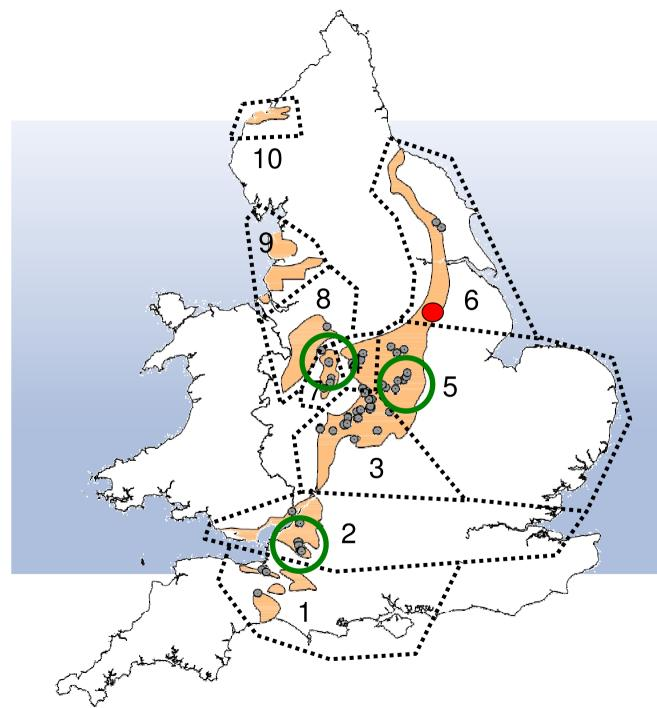


• x x x • √ √ √

• 🗸 🗸 🗴

• 🗸 🗸 🗴

• 🗸 🗴 🗴



Dams on MM

Lincoln RWR

58 Dams identified wholly or substantially on MM strata

= Dams visited



Dams on MM

Dam	Year Built	Primary Function	Dam Type	Height (m)	Length (m)	Capacity (m ³)
Upper Litton	1850	River Flow Compensation	Earthfill Embankment	19	120	459,100
Tardebigge	1822	Canal feeder	Gravity & Earthfill	18	460	396,640
Blithfield	1953	Public Water Supply	Earthfill Embankment	16	856	18,172,000
Cropston	1870	Public Water Supply	Gravity & Earthfill	15	600	2,528,000
Bittell Upper	1832	Canal feeder	Earthfill Embankment	15	255	1,022,400
Belvide	1833	Canal feeder	Earthfill Embankment	14	1,025	2,196,000
Leigh	1889	Public Water Supply	Gravity & Earthfill	13	300	120,000
Chew Valley Lake	1957	Public Water Supply	Earthfill Embankment	12	470	20,457,000
Thornton	1854	Public Water Supply	Gravity & Earthfill	12	500	1,320,000
Chew Magna	1850	River Flow Compensation	Gravity & Earthfill	12	98	113,650
Swithland	1894	Public Water Supply	Earthfill Embankment	11	406	2,227,540
Durleigh	1839	Public Water Supply	Gravity & Earthfill	11	430	959,000
Lawton Hall Lake	1760*	Fishing	Earthfill Embankment	11	-	127,000
Church Wilne	1971	Public Water Supply	Gravity & Earthfill	10	2,220	2,790,000
Westwood Gt Pool	1870	Landscape	Gravity & Earthfill	10	270	400,000
New Waters	1765	Landscape	Gravity & Earthfill	10	-	110,000
Washing Pool	1750*	Landscape	-	10	-	38,010
Hundred Pool	1750*	Landscape	-	10		27,300
Shustoke Lower	1885	Public Water Supply	Earthfill Embankment	8	1,950	1,921,000
Bittell Lower	1811	Canal feeder	Gravity & Earthfill	8	260	196,400
Lower Litton	1850	River Flow Compensation	Gravity & Earthfill	8	160	109,100
Ragley Hall Lake	1625	Landscape	Gravity & Earthfill	8	100	55,000



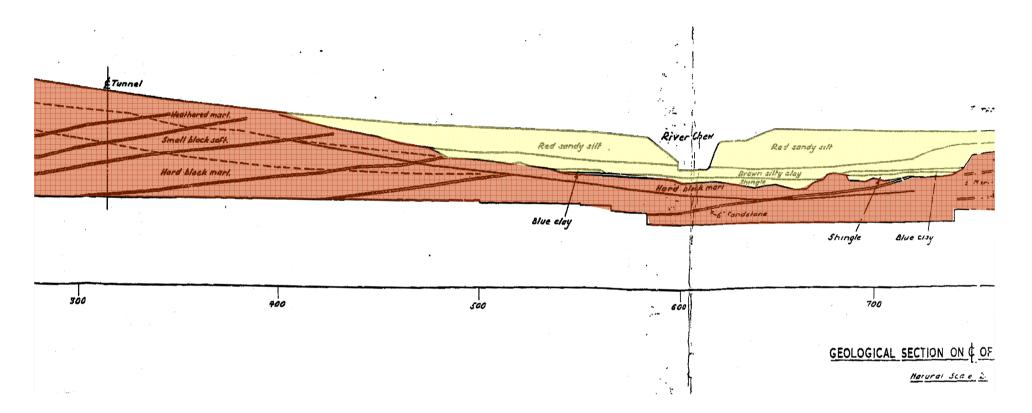
Chew Valley Dam, Bristol

- Bristol Water
- Constructed 1957
- Public Water Supply
- 12m high, 470m long
- Capacity 20,457,000 m3
- Clay core with concrete cut-off
- Minor leakages only



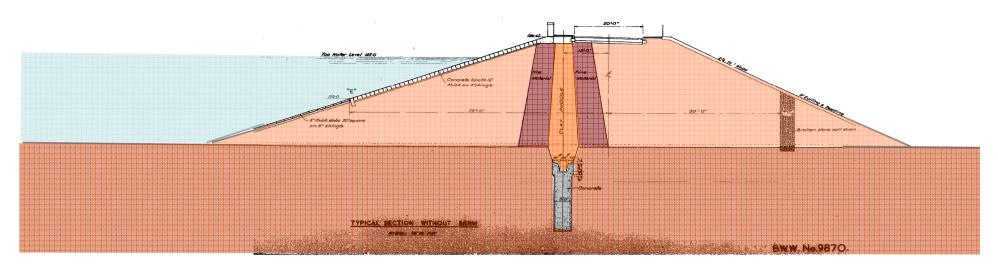


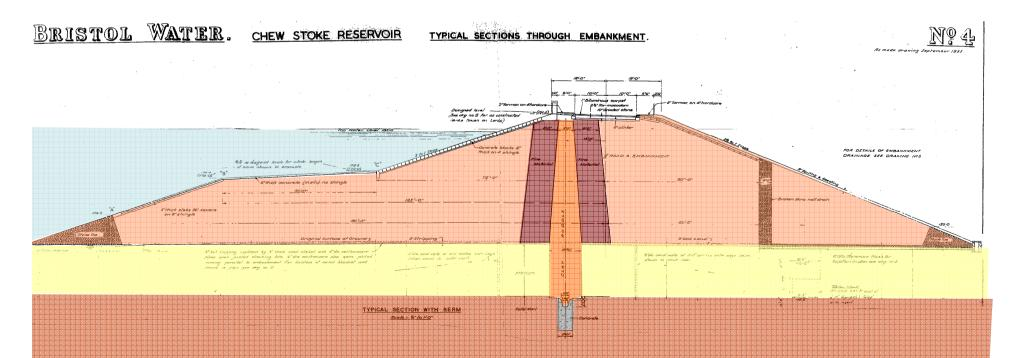
Chew Valley Dam, Bristol






Chew Valley Dam, Bristol







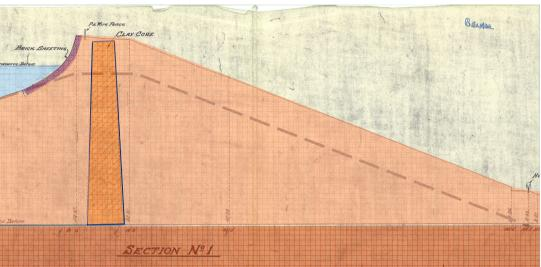


- British Waterways
- Constructed 1833
- Canal Feeder
- 14m high, 1,025m long
- Capacity 2,196,000 m3
- Clay core
- Foundation leakages around the "morass"





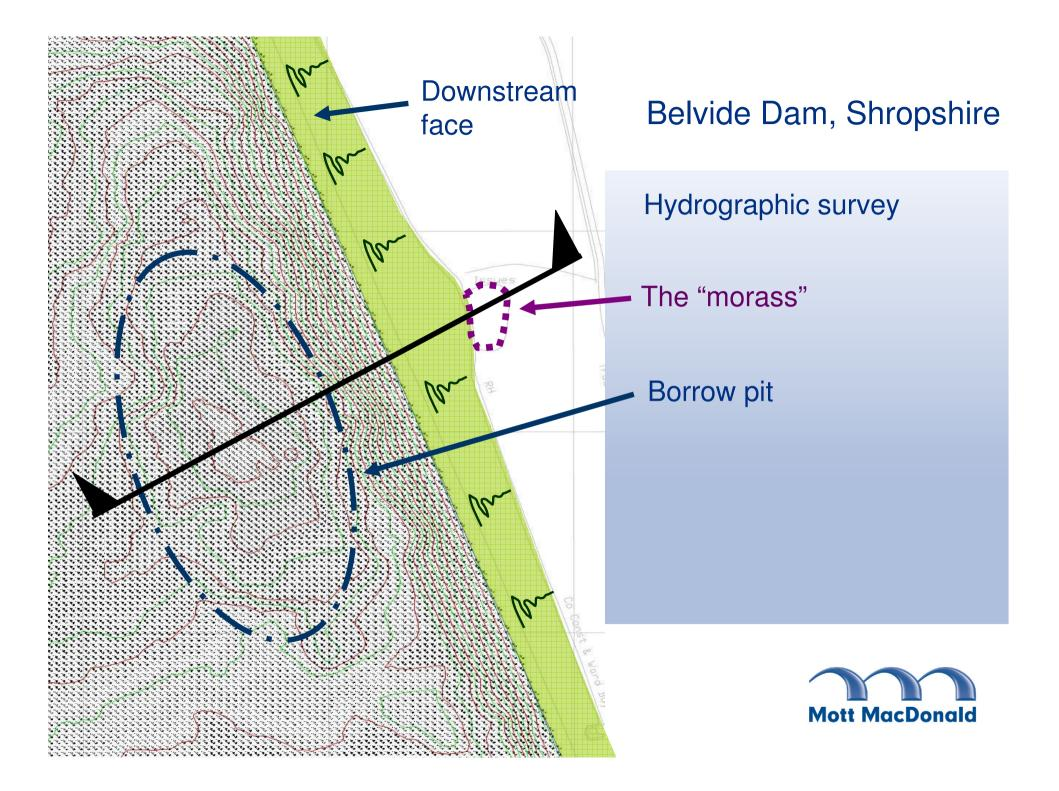


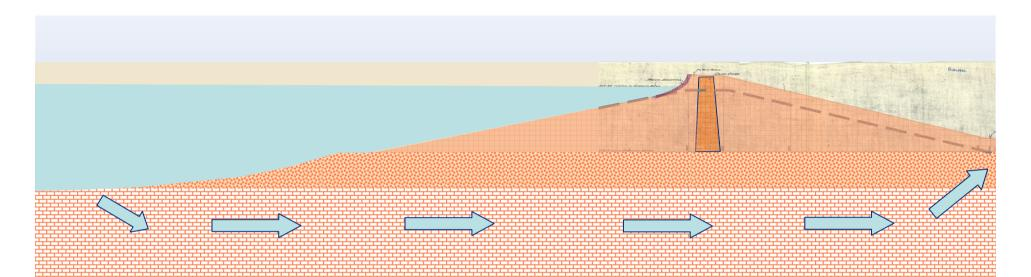












- More weathered (less permeable) material near surface
- removed by borrow pit, exposing the less weathered, more fissured and more permeable layers at depth,
- allowing seepage below the dam at a deeper level.



Dams on MM

•	Dams of homogeneous
	construction

- Older dams
- Smaller dams < 10m (mostly < 7m)
- Private ownership
- Less information, more difficult to obtain
- Numerous dams successful & long-lived despite poor construction techniques

Name	Date	<u>Height (m)</u>
Westwood Great Pool	1870	10
Ragley Hall Lake	1625	8
Gap Pool, Ranton	1800	7
Canwell Estate Reservoir	1880	7
Olton	1798	6
Ashford	1934	6
Mallory Park Large Lake	1950	5
Wollaton Park Lake	1800	5
Broadwater, Packington	1970	5
Middleton Hall Lake	1875	5
Kilnwick Percy Fish Pond	1784	5
Park Meadow, Packington	1600	5
Coombe Pool	1718	4
Holly Bush Lake	1700	4
Hall Pool, Packington	1751	4
Groby Pool	1900	3
Londesborough Park Lake	1700	2
Sudbury Lake	1785	1



Conclusions from Case Histories

- Dam construction on MM can be successful
- No instances of slope failures, inadequate strength, excessive settlement due to MM
- No instances of dissolution failure or water quality issues due to presence of sulphate minerals
- Several instances of leakage



Conclusions from Case Histories

- Larger dams have puddle clay cores, suggesting leakage is a significant concern
- Many smaller ones do not, suggesting that it may be possible to form an impermeable embankment from the weathered material, which has fewer open fissures
- Belvide example seems to support the idea that fissure permeability is dominant, so that the more weathered material is less permeable



Importance of Compaction

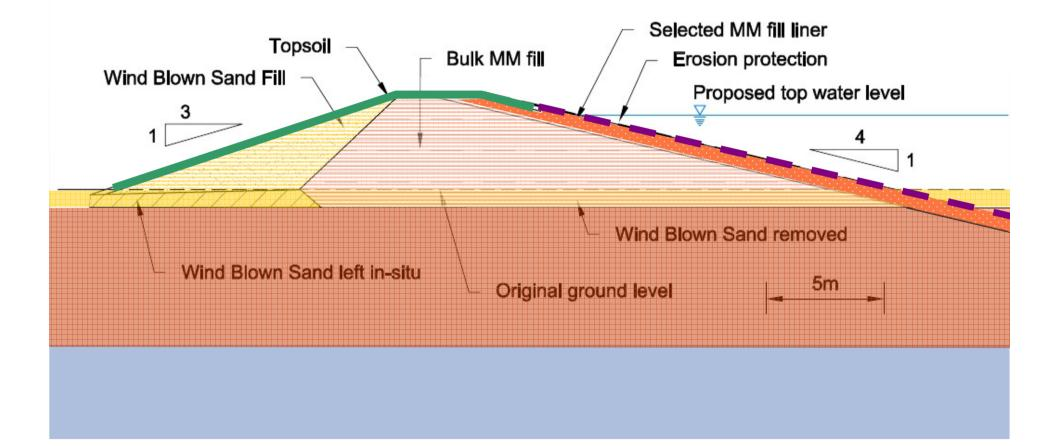
"The permeability of in-situ clays and soft mudrocks is strongly affected by slightly open fissures. These are difficult to discover from site investigation as the permeability of the parent intact material is very low." ...

"It is difficult to prove the absence of open fissures and low bulk permeability. However, field experience is that when these materials are placed as fills using modern plant, a uniform low permeability results."

The effect of compaction on bulk permeability of stiff clay and mudrock – field experience from embankment dams, by Vaughan, P.R., et al. – 5th ICEG Conf on Environmental Geotechnics, 2006



Lincoln Raw Water Reservoir





Lincoln WTW – Progress on RWR site

Topsoil being stripped Earthworks trial panel: Thursday 21 June 2012 Main earthworks to start ...

Monday 25 June 2012



Lincoln WTW – Progress on RWR site





Thanks to

Anglian Water

- **Bristol Water**
- **British Waterways**
- Severn Trent Water
- Environment Agency
- Laura Jarvis
- Many others

- Lincoln Project Case
- **Colin Hunt**
 - **David Brown**
 - Ian Hope

-

data on dams





www.mottmac.com